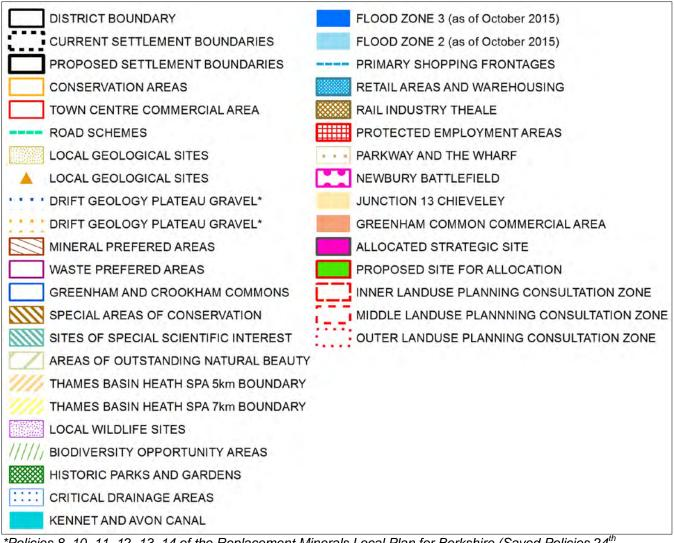
#### **Proposals Map**

The proposals map is based on the Core Strategy Proposals Map and uses the same layers.

It has been updated to show the <u>proposed settlement boundary</u> and <u>proposed sites for</u> <u>allocation</u>, as well as the most up to date flood zone data.

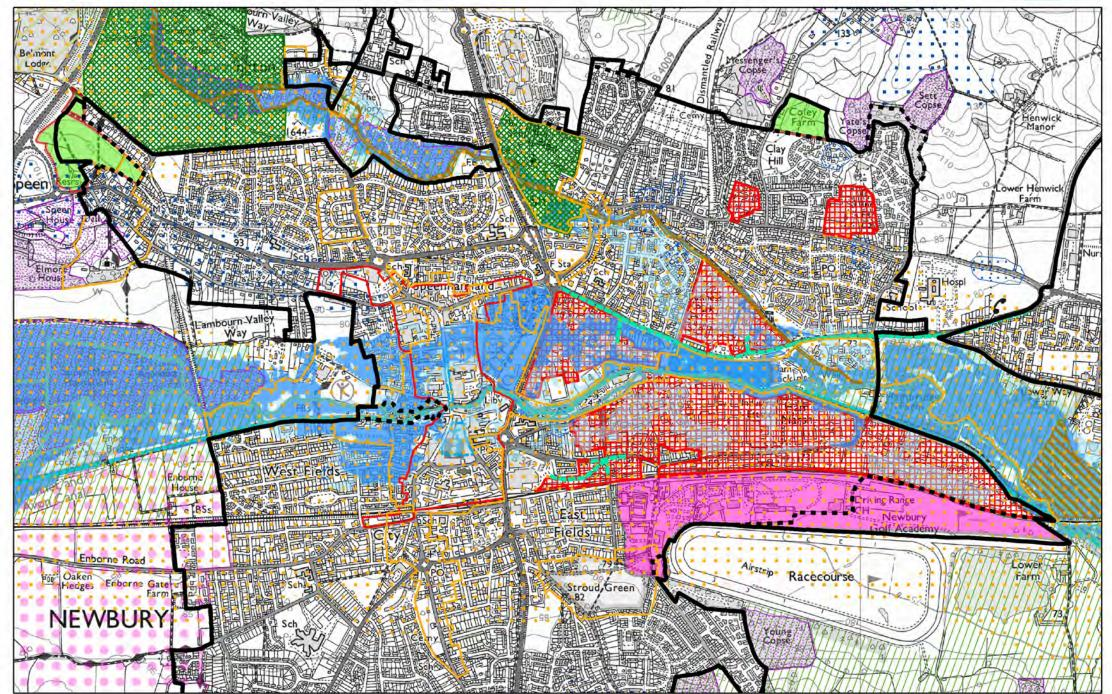
#### Proposals Map Legend



\*Policies 8, 10, 11, 12, 13, 14 of the Replacement Minerals Local Plan for Berkshire (Saved Policies 24<sup>th</sup> September 2007).

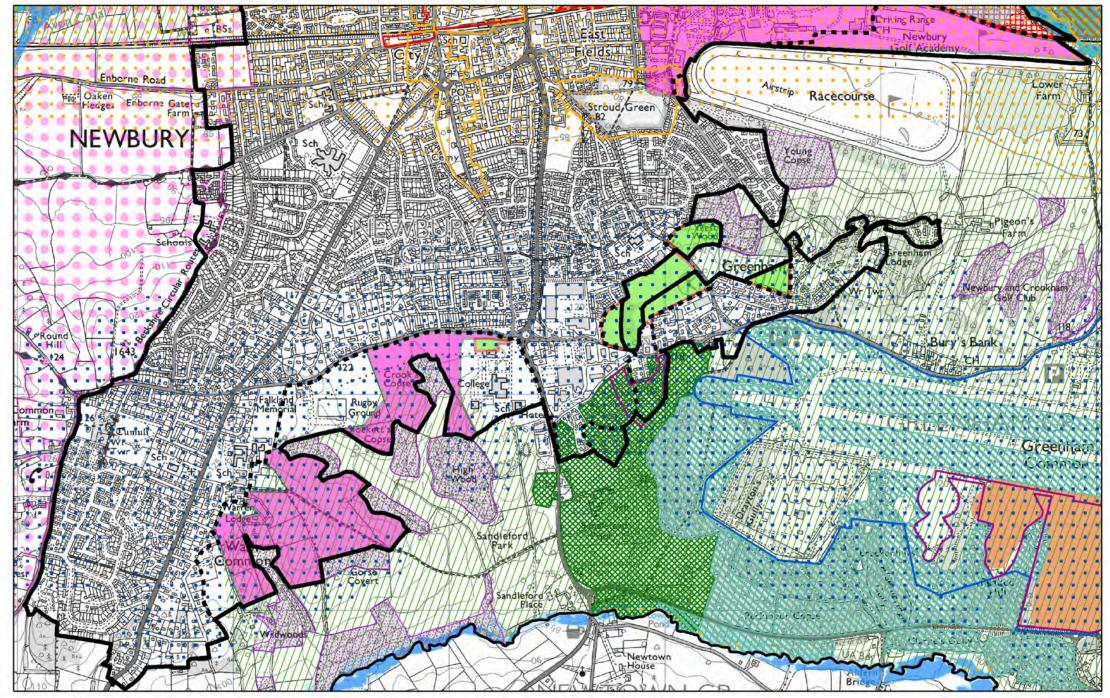
### Proposals Map - Newbury (North)





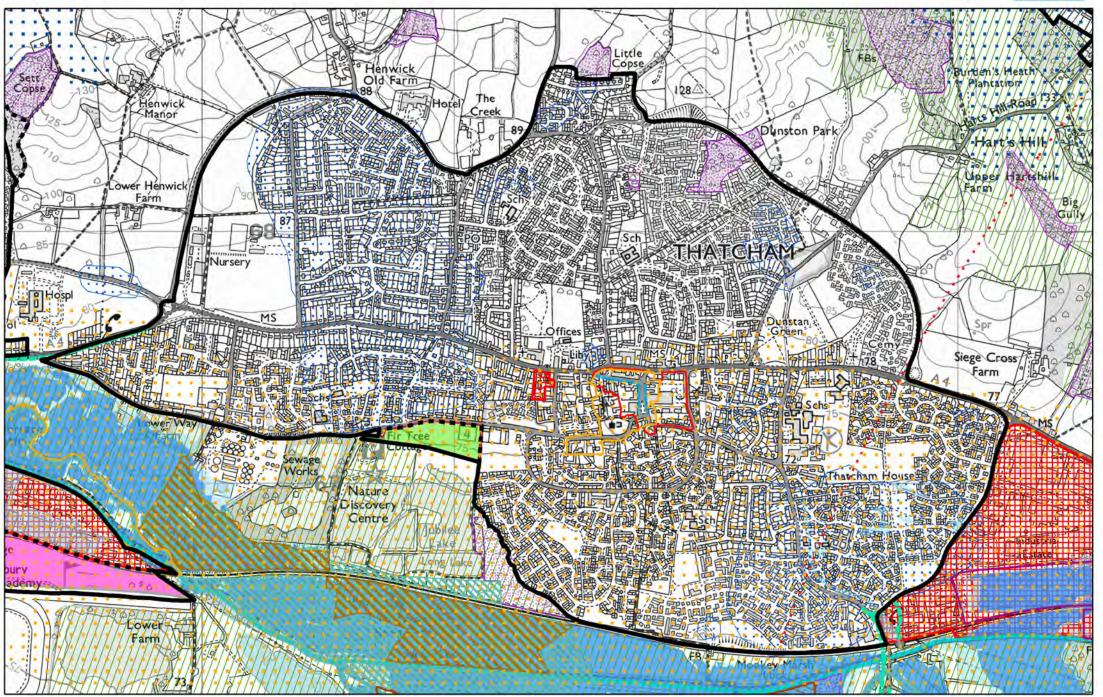
### Proposals Map - Newbury (South)

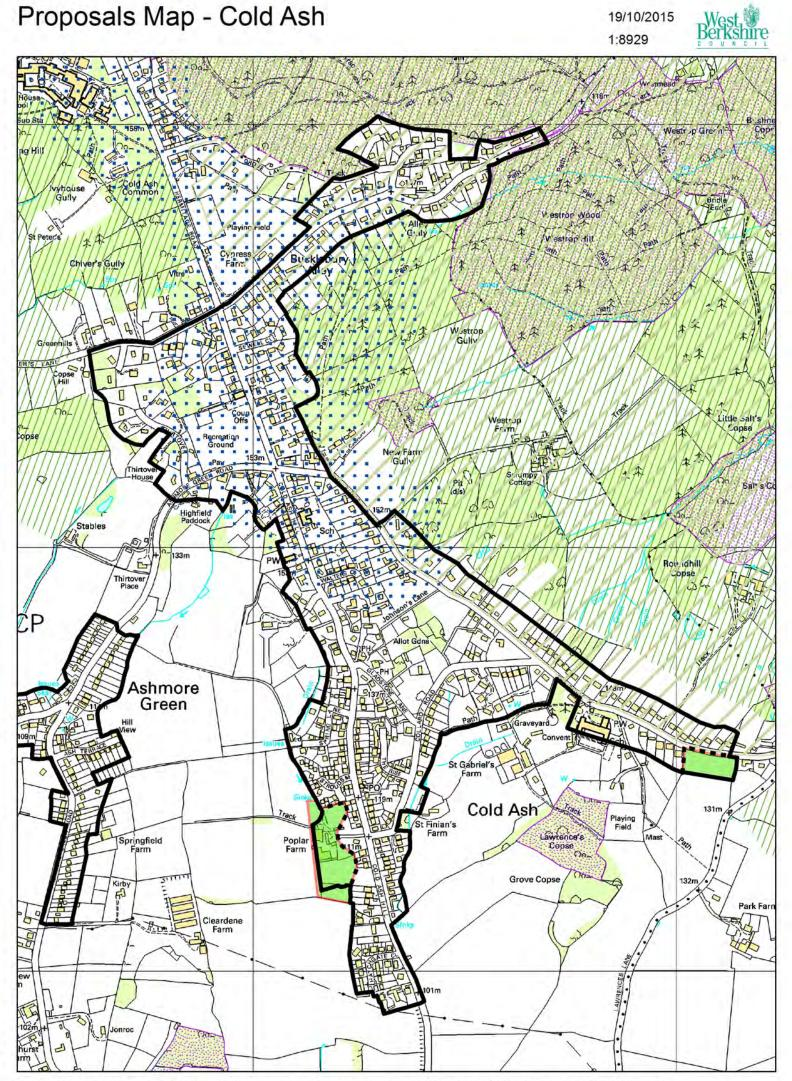




## Proposals Map - Thatcham

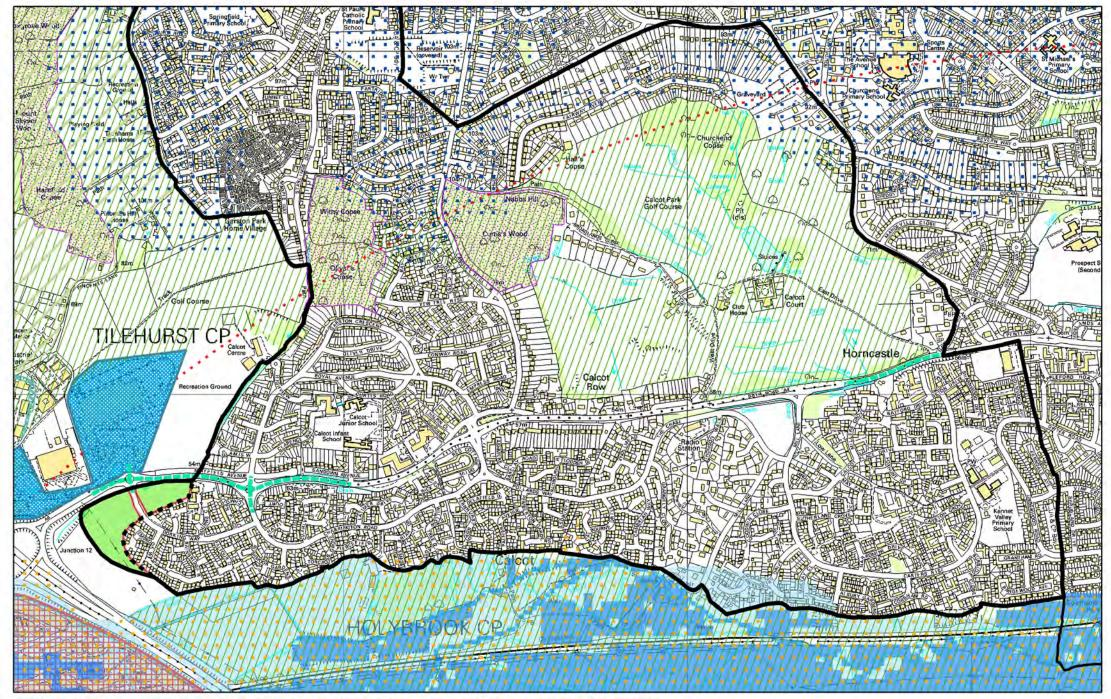






Reproduced from Ordnance Survey map with the permission of the Controller of Her Majesty's Stationery Office (c) Crown Copyright 2015. West Berkshire District Council 0100024151.

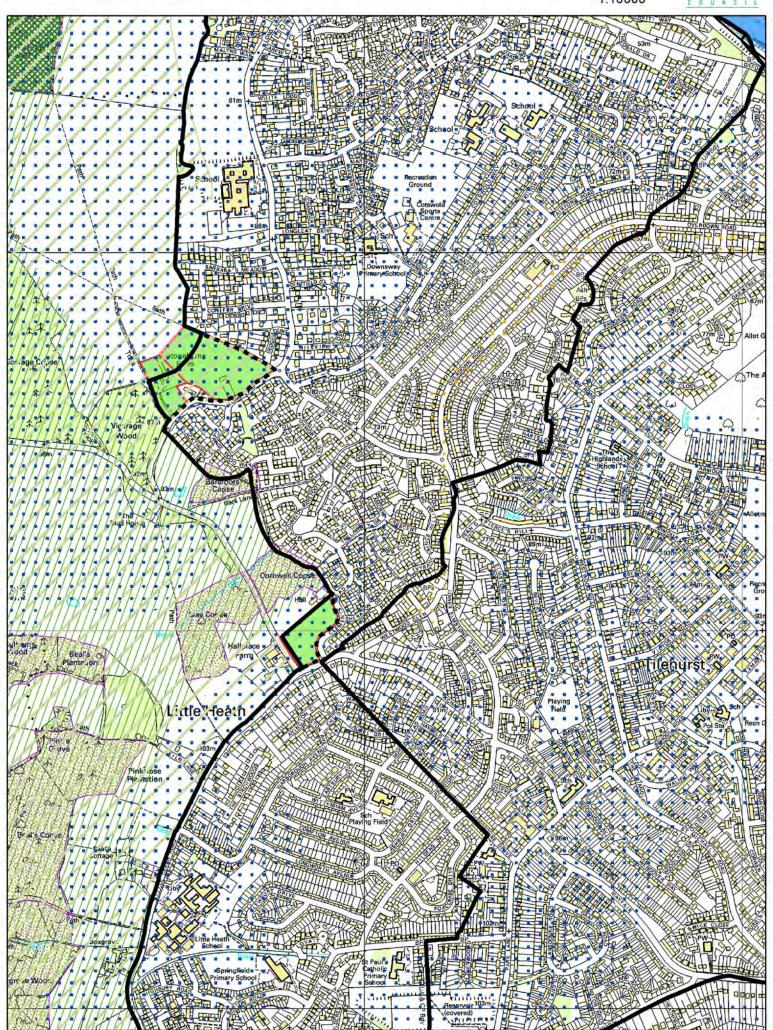




# Proposals Map - EUA (Tilehurst)

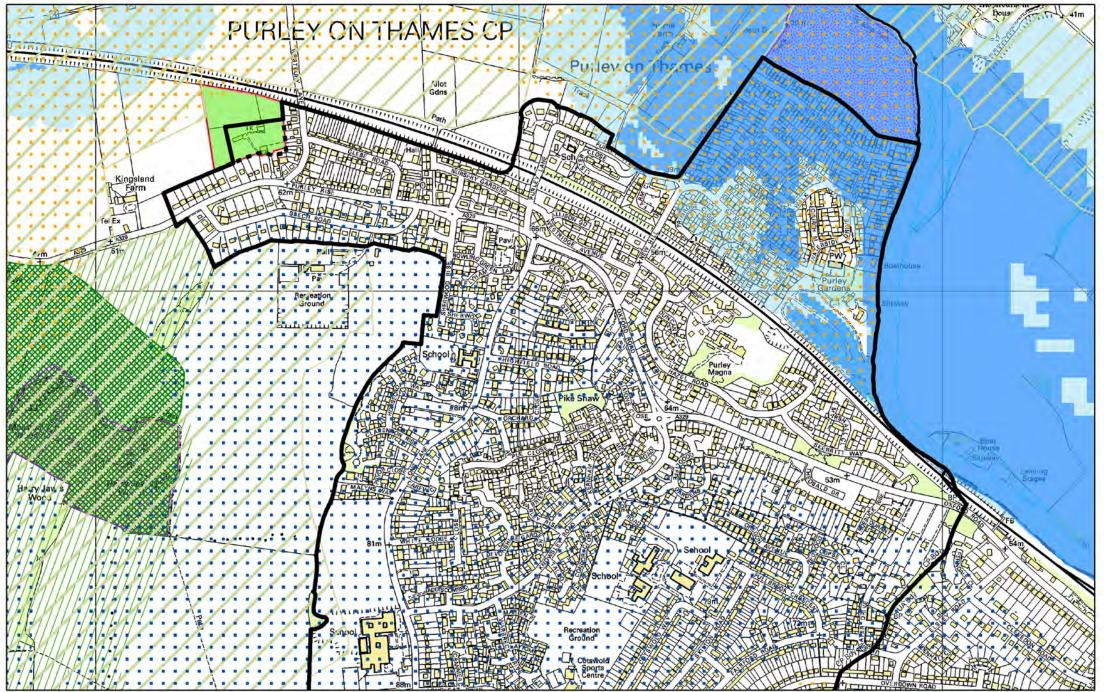
19/10/2015 1:10000





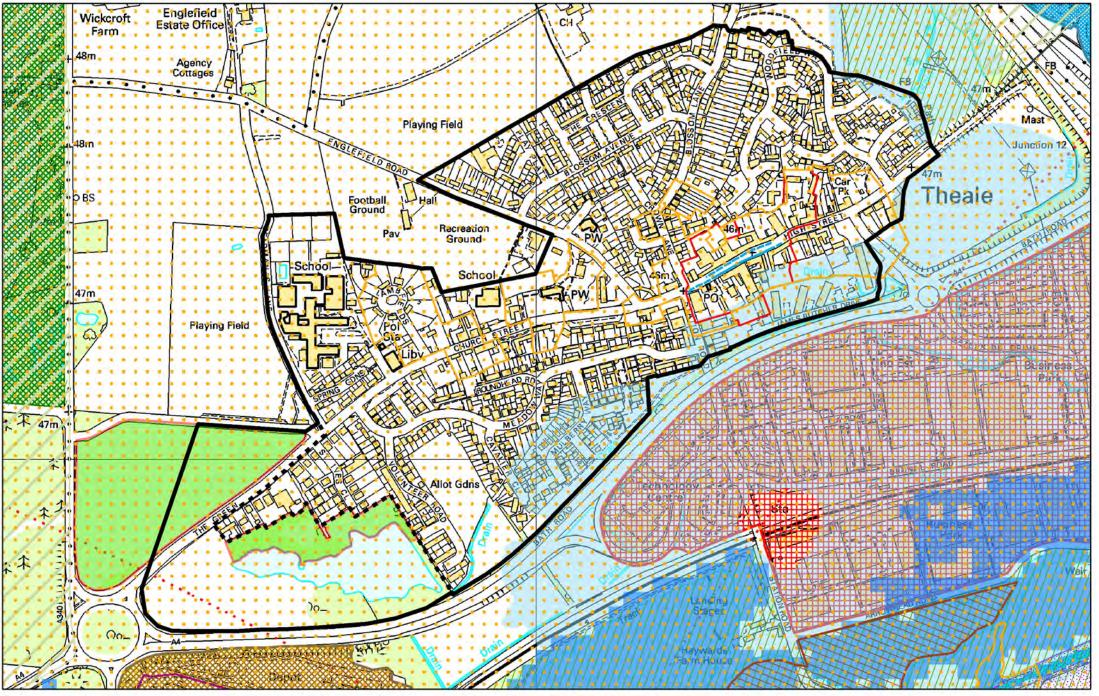
### Proposals Map - EUA (Purley-on-Thames)





## Proposals Map - Theale

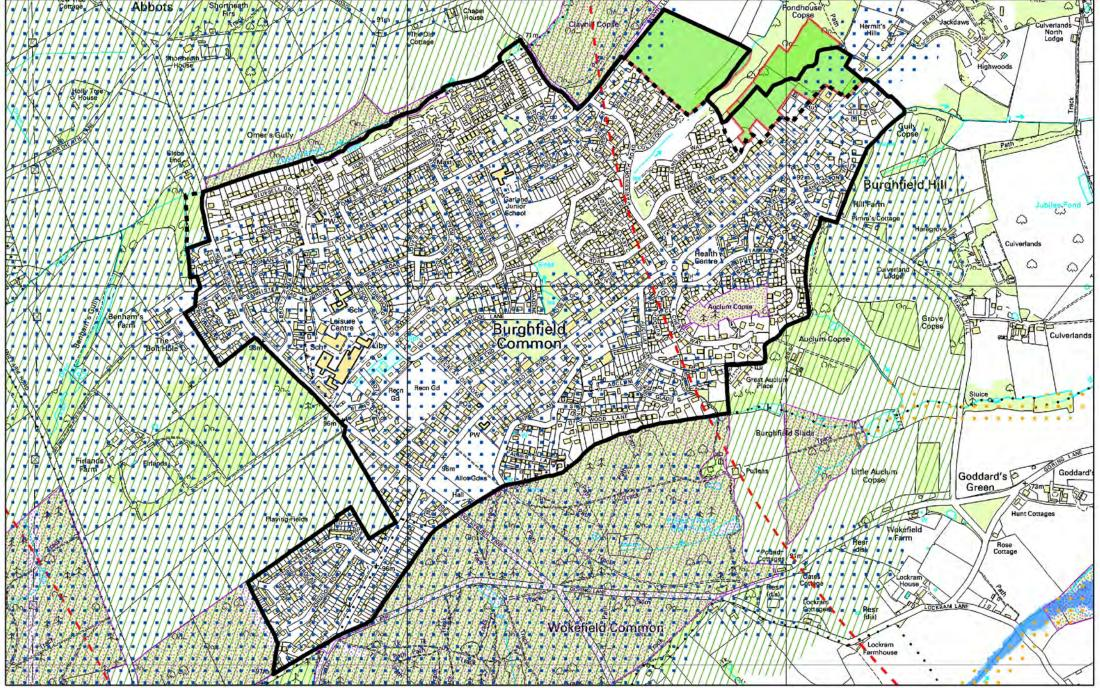




# Proposals Map - Burghfield Common





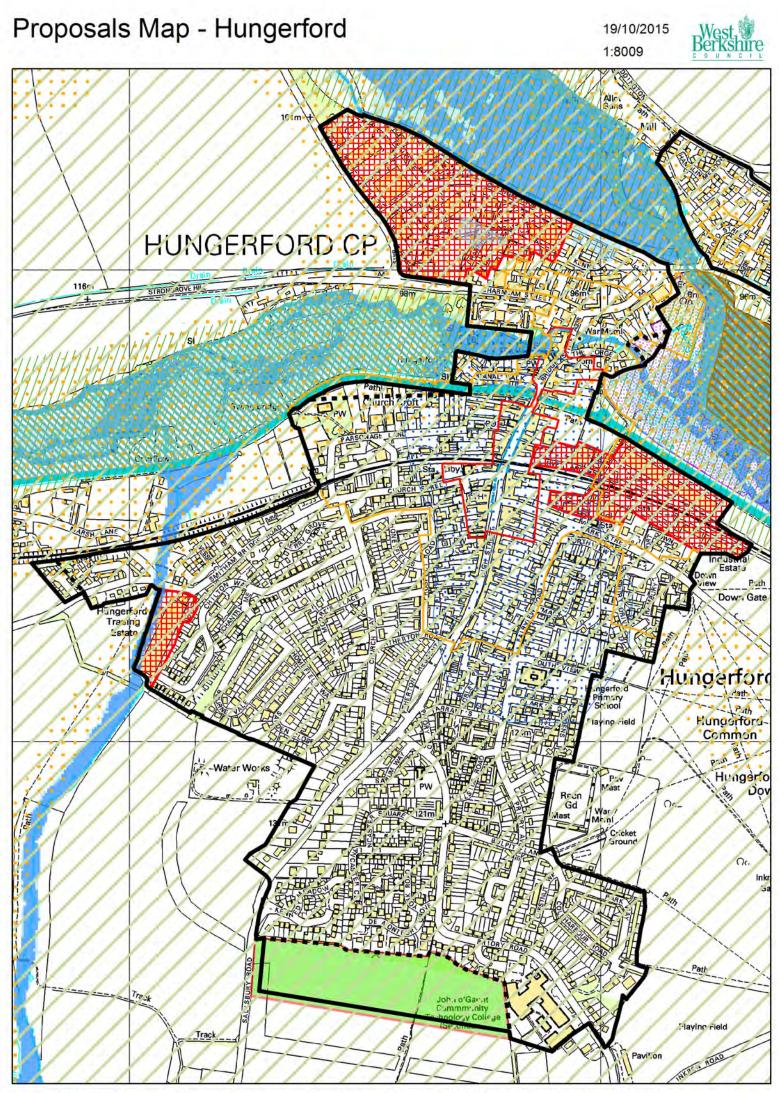


#### Proposals Map - Woolhampton



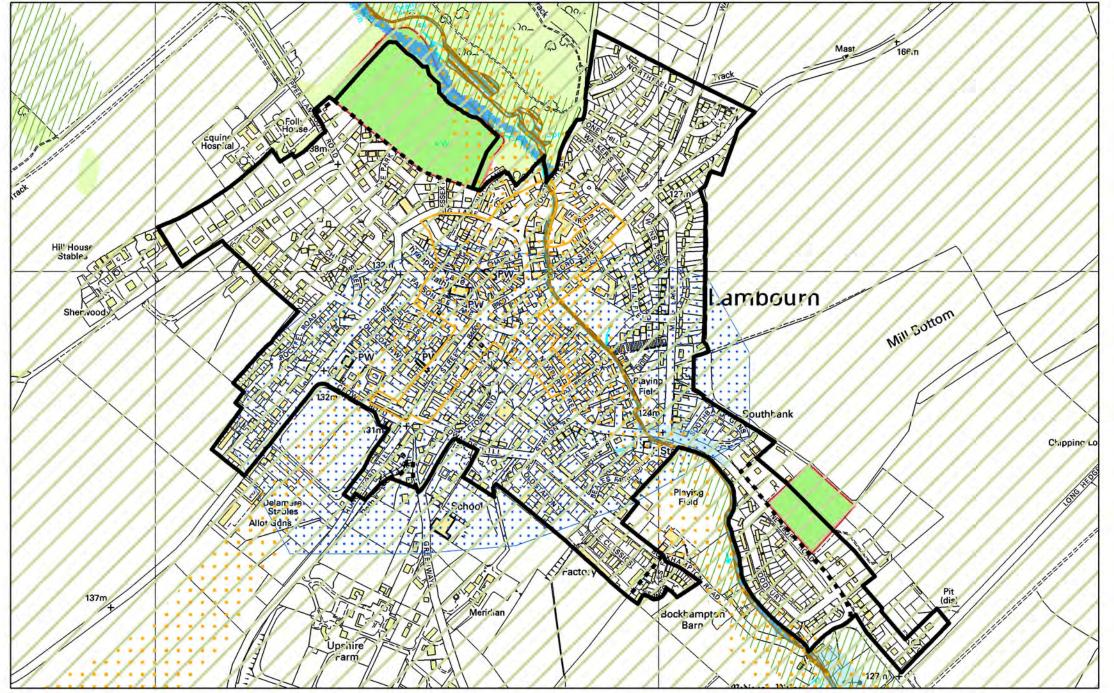






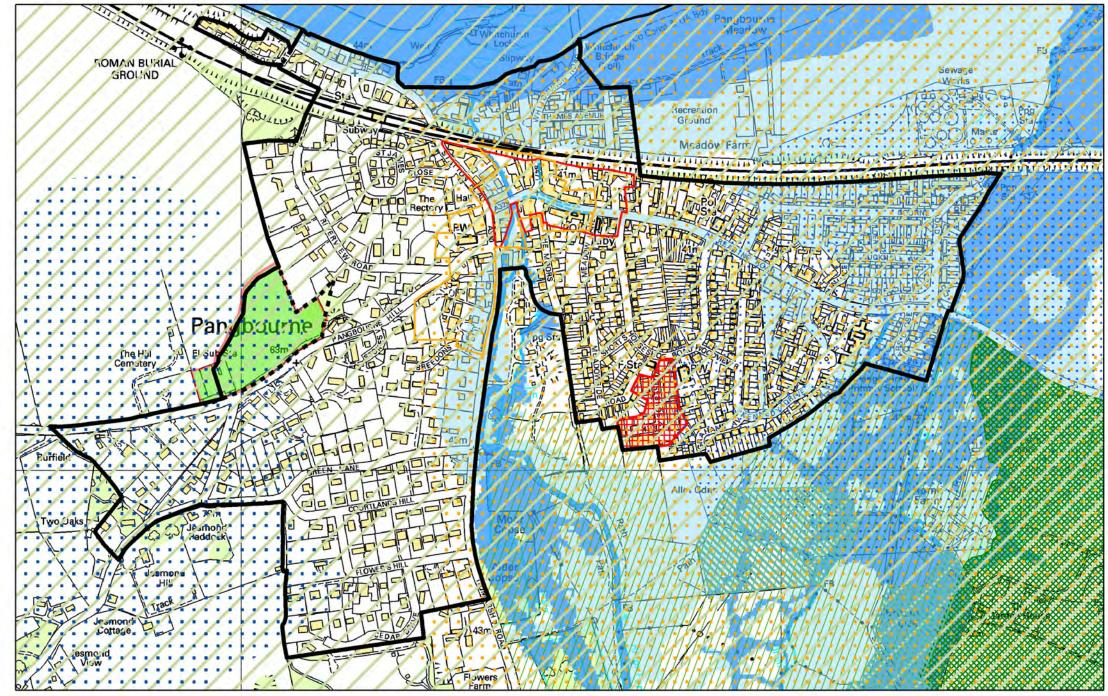
## Proposals Map - Lambourn





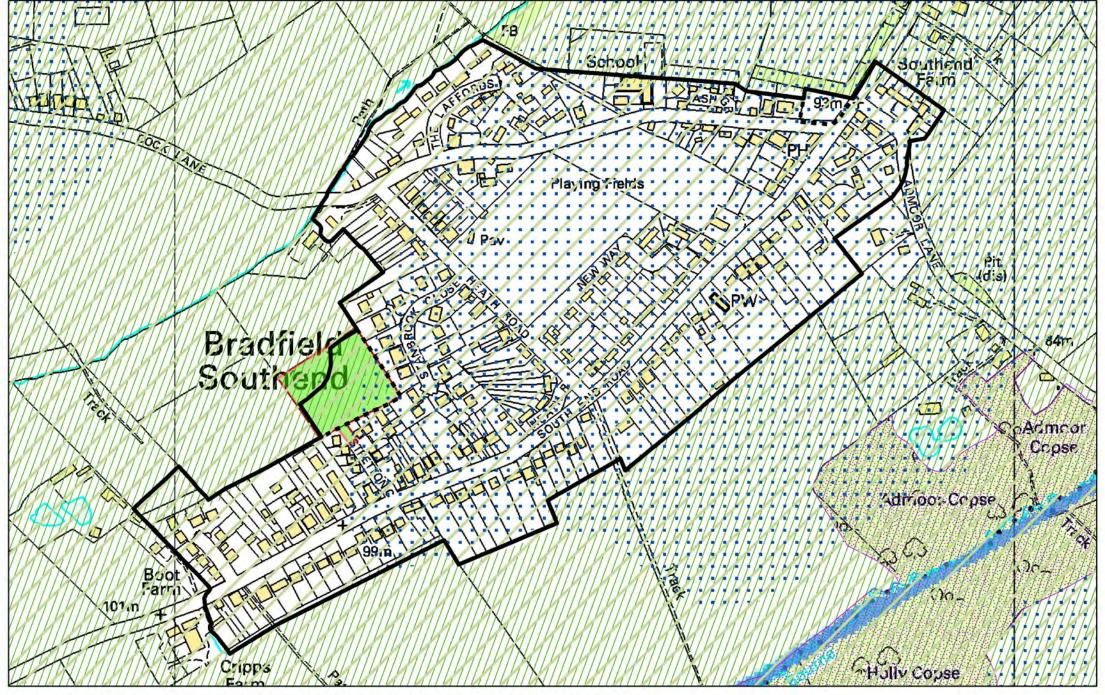
### Proposals Map - Pangbourne





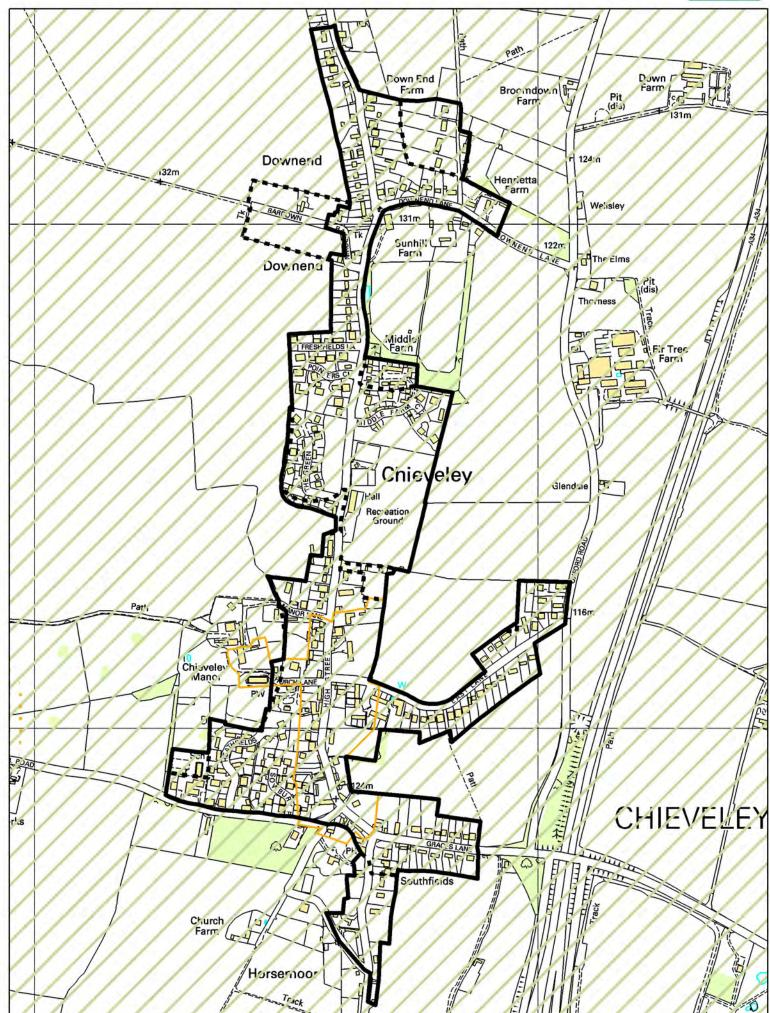
#### Proposals Map - Bradfield Southend

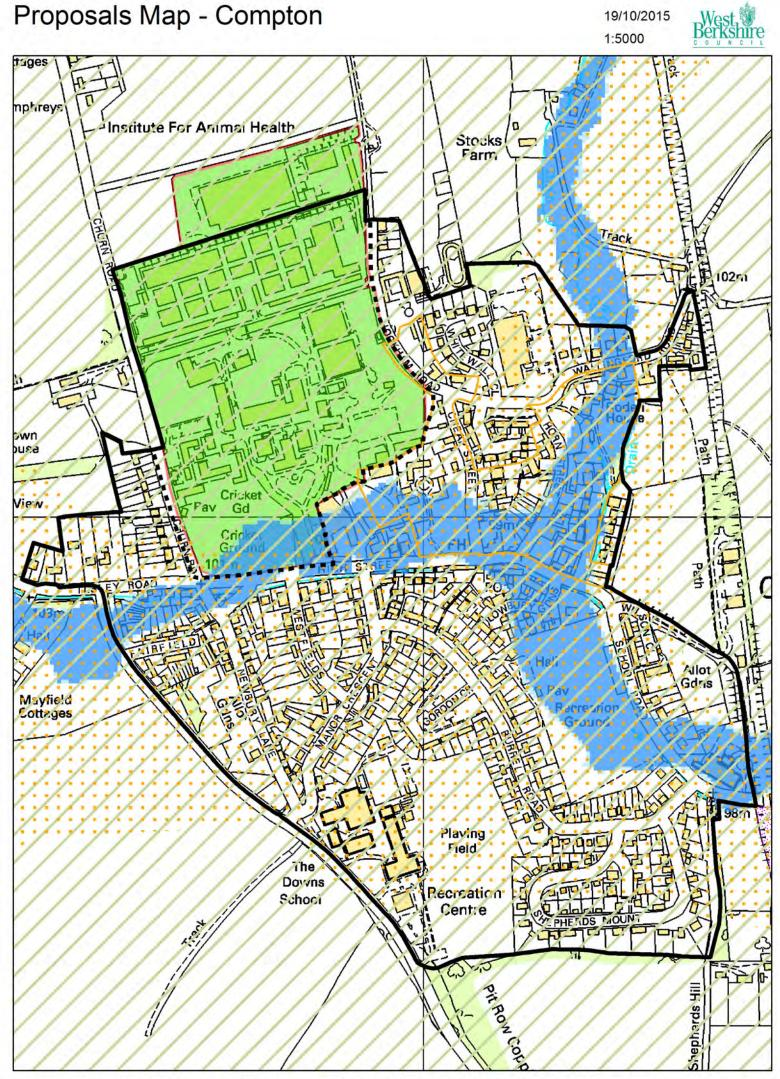


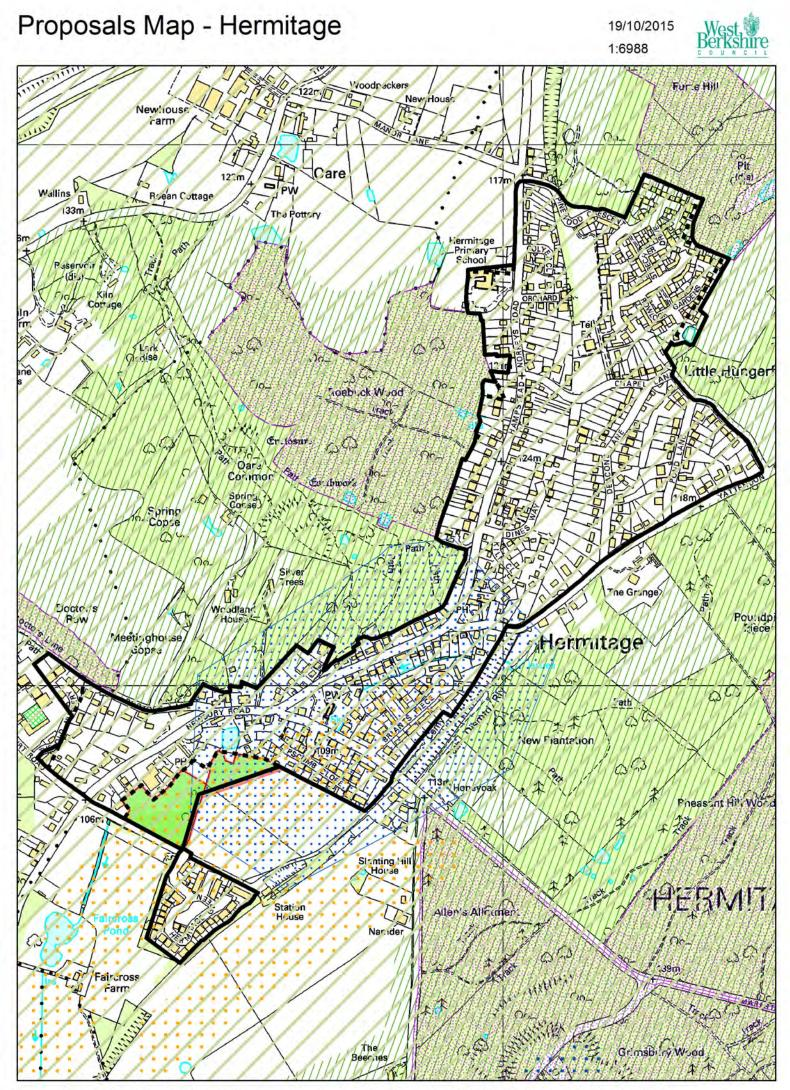


Proposals Map - Chieveley

19/10/2015 1:7500







#### Proposals Map - Kintbury

19/10/2015 1:5483



